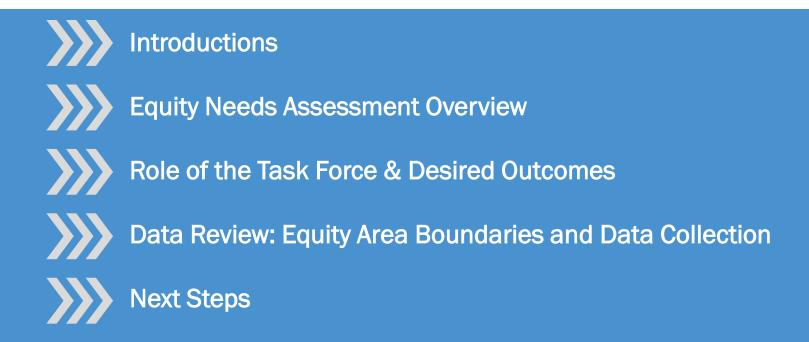


Equity Needs Assessment Task Force Meeting # 1




Meeting Agenda





Tell Us About You!



Name | Organization | Highest Equity Need from your Perspective



What is an Equity Needs Assessment?

- Identify <u>Equity Target Areas</u>. These may be areas that have been traditionally underrepresented in the transportation planning process, underserved by transportation investments, or have been disproportionate burdened by transportation projects
 - Inclusive of those communities targeted in E.O. 12898
- Identify disparities in transportation performance by neighborhood
- Addresses transportation disparities

How is an Equity Needs Assessment conducted?

- 1. Identify the **Equity Target Areas**
- 2. Analyze existing transportation disparities:
 - Geographic data and GIS modeling
 - Input from this group
 - Past engagement efforts
- 3. Generate project recommendations and costs to incorporate into the Long Range Transportation Plan (LRTP)

Why Now?

- Racial and Ethnic minority neighborhoods and low-income neighborhoods and individuals have historically absorbed the negative impacts of our transportation infrastructure
- These impacts will continue to affect these communities today and in the future
- Efforts must be made to address these disparities and actively mitigate the existing impacts

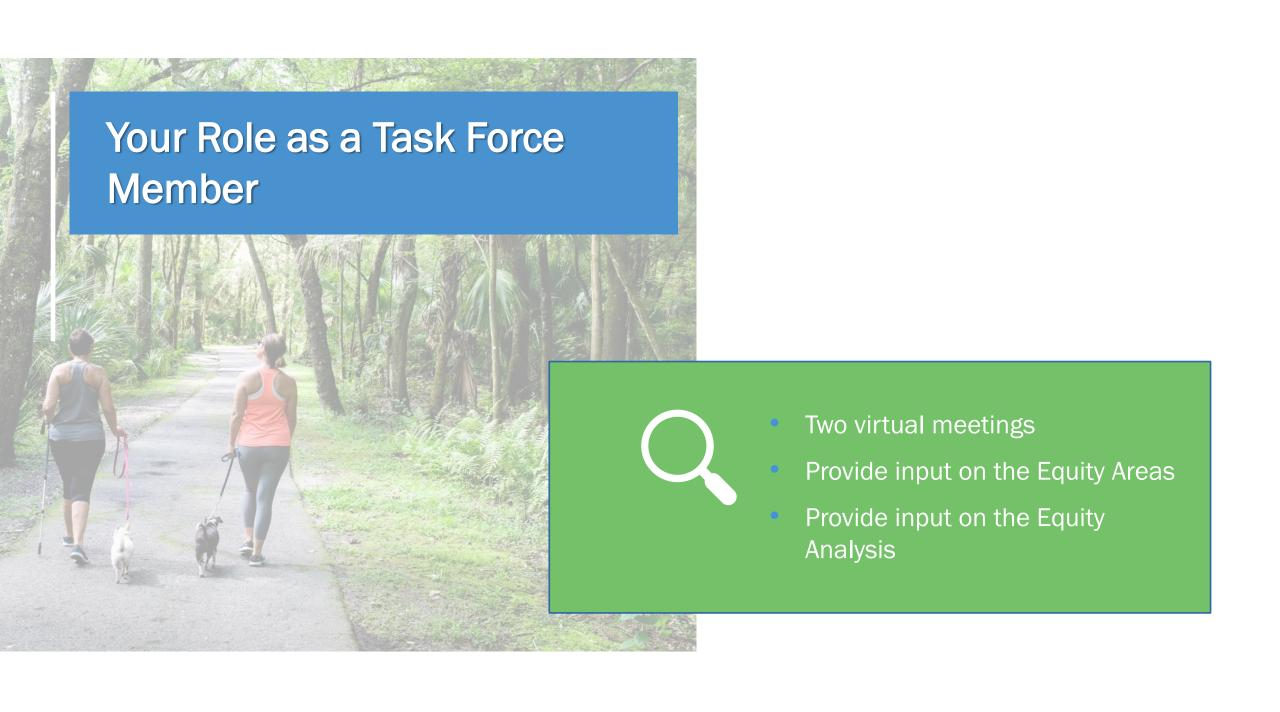
Why Now?

- Hillsborough TPO is currently conducting its 5-year update of the Long-Range Transportation Plan
- Equity Needs Assessment will be a new component to the LRTP that will carry into future updates



Role of the Task Force







Data Overview

Good Repair and Resiliency

- Sidewalk & pavement conditions
- Signal condition/age
- Tree canopy/urban heat island
- Street light availability
- ADA compliancy

Vision Zero

- Fatalities and serious injuries
- Non-motorized crashes with serious injuries and fatalities
- Posted speed

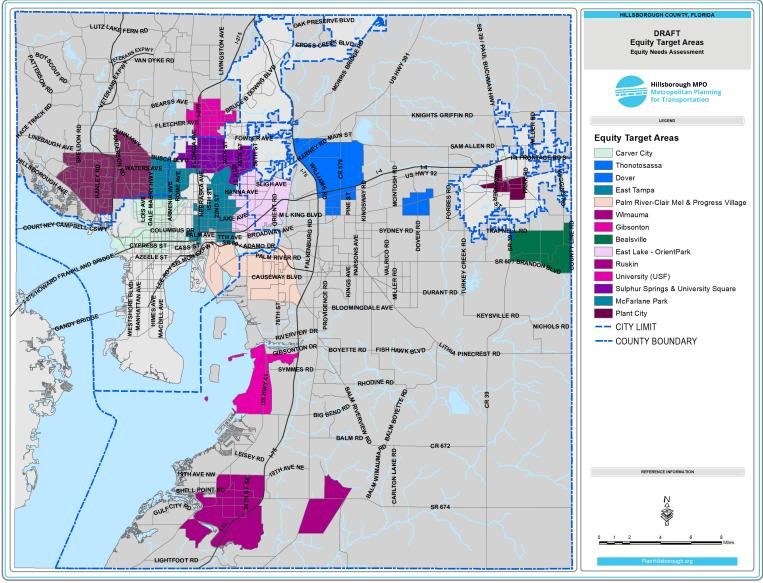
Smart Cities

Air quality: number of households within 300 meters of high-volume roadway

- **Real Choices**
- Jobs & people served by transit
- Bus stop conditions and amenities
- Walk and bike level of traffic stress (LTS)

Do these data points match your understanding of equity in Hillsborough County? Please share your thoughts

Equity Needs Areas



Do these Equity Areas match your understanding of where needs are the highest in Hillsborough County? Please share your thoughts

Refer to PDF maps as needed



What to expect...

- Collection of input from this meeting will inform the analysis and Equity Area boundaries
- Our next (and final) meeting will include
 - Preliminary results of the analysis
 - Disparities in equity areas
 - Draft list of projects
 - The opportunity to provide feedback on the results above

Thank you!

Joshua Barber, Senior Planner | PlanHillsborough barberj@plancom.org (813) 576 2313

Riva Heinrich, Planner | Kittelson & Associates rheinrich@kittelson.com (813) 556 6974